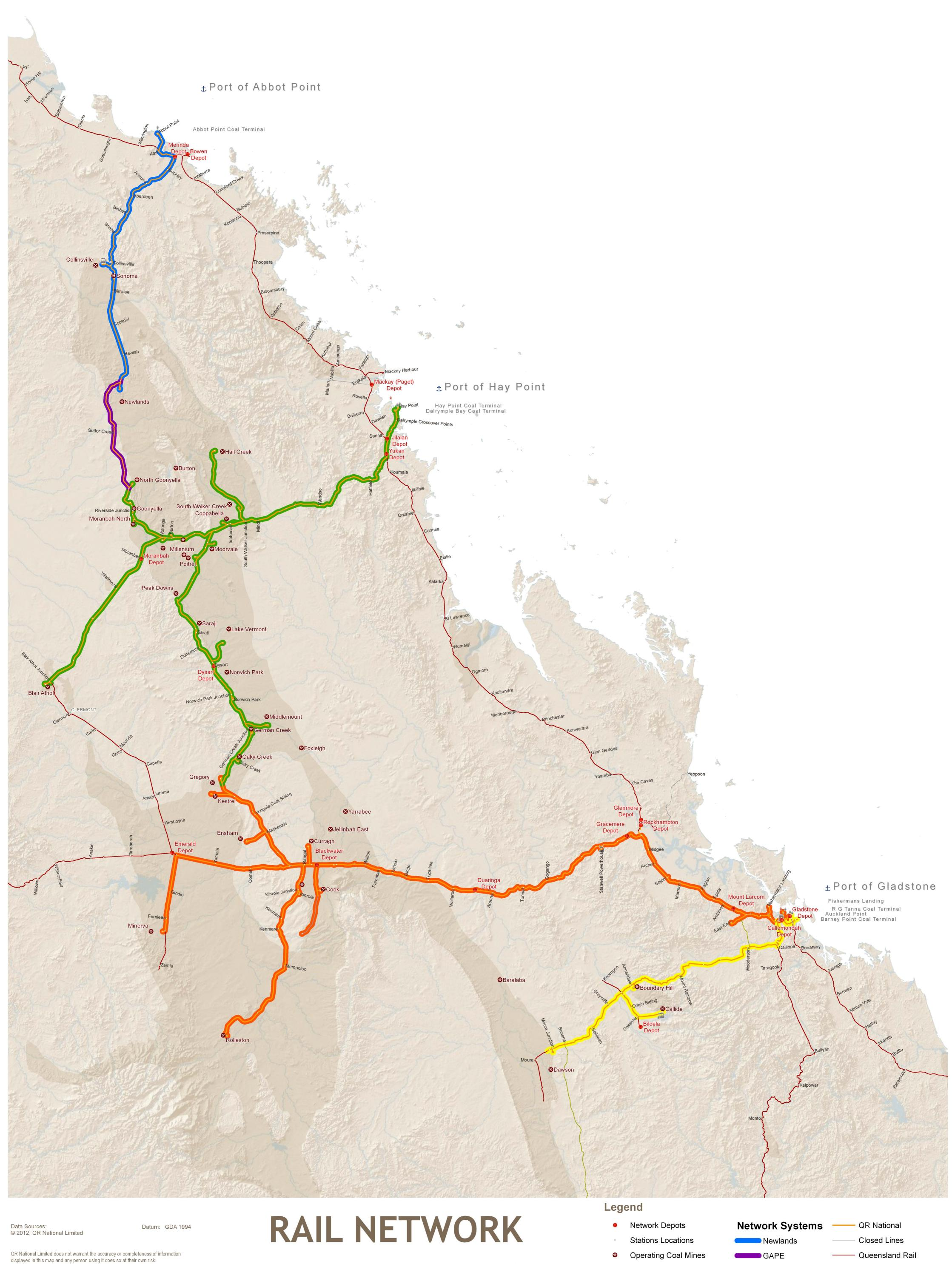


NETWORK

Annex Y

Aurizon Network – Central Queensland Coal Network and System Maps



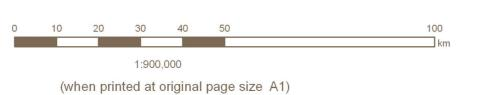
Issue 10.00.1 - 09 October 2012 Contact: aim@qrnational.com.au QR National Network Assets - 20120824 - \\...\...\QRN_Network_Map_A1_v10_00_1

This drawing is for the exclusive use of the persons to whom it was originally distributed

QR National Limited shall bear no responsibility or liability

for any errors, faults, defects, or omissions in the information.

and is not to be disseminated, copied or distributed by any other party.

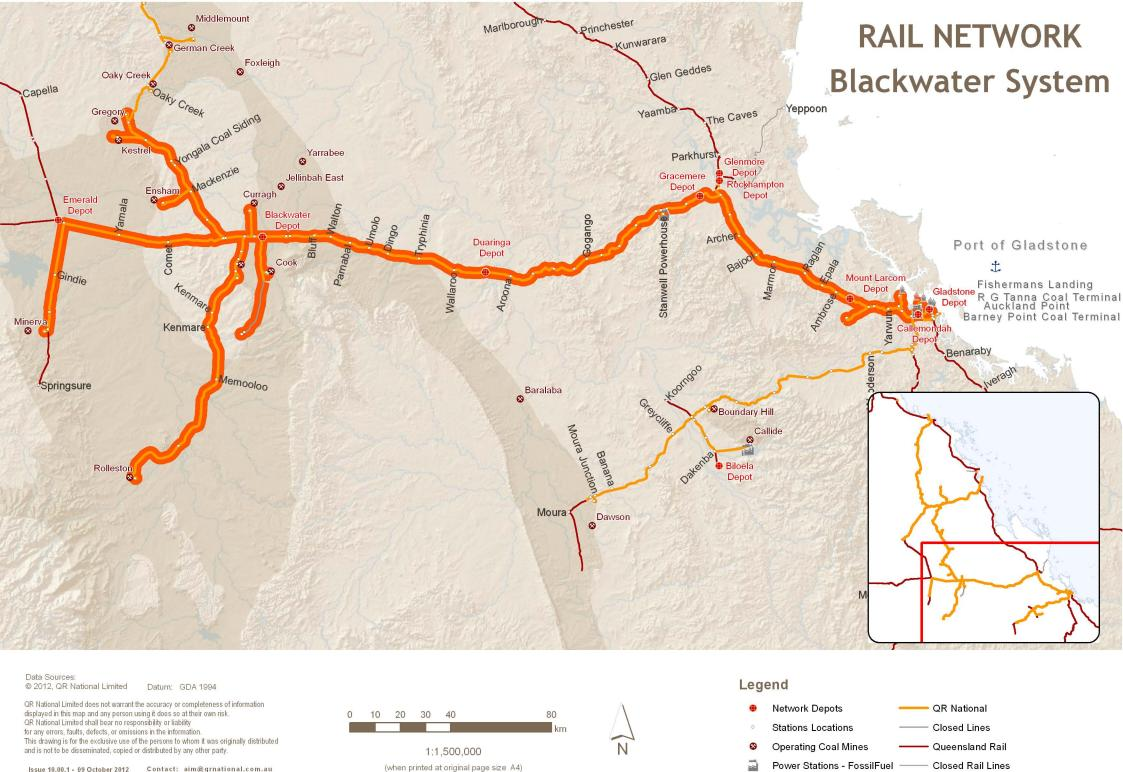




Power Stations - Fossil Fuel Goonyella

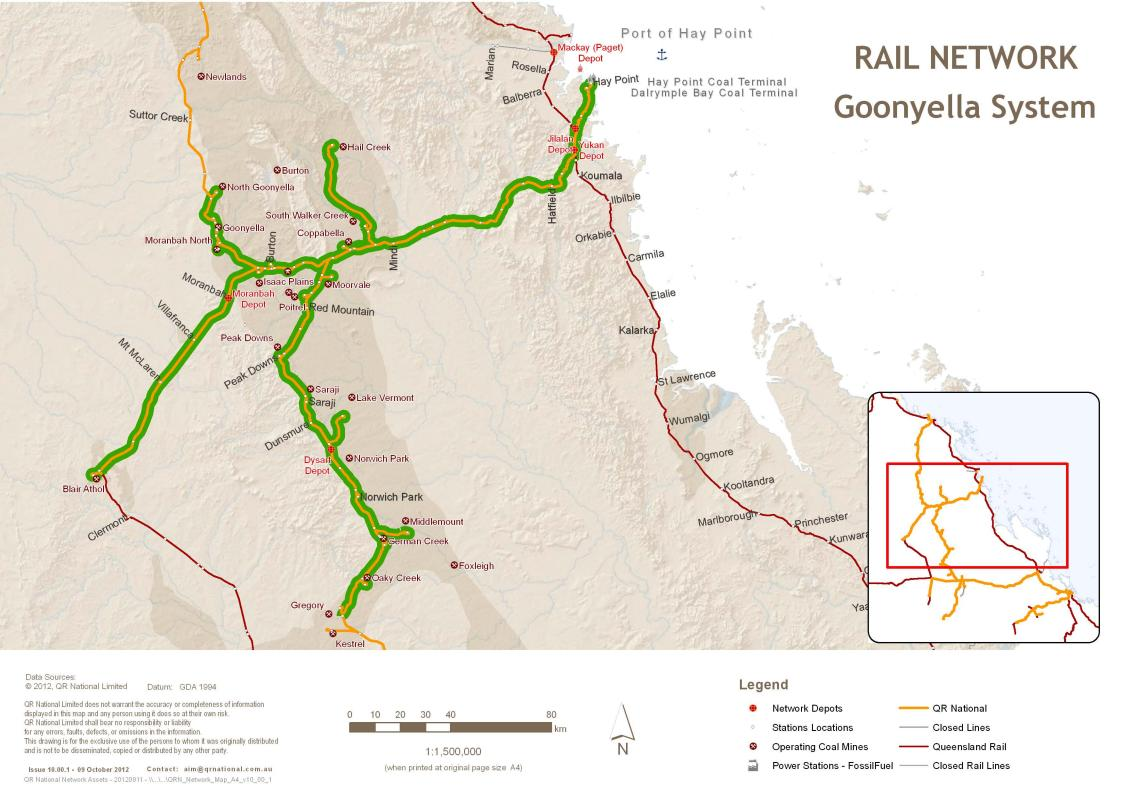
Closed Rail Lines WIRP Moura Link

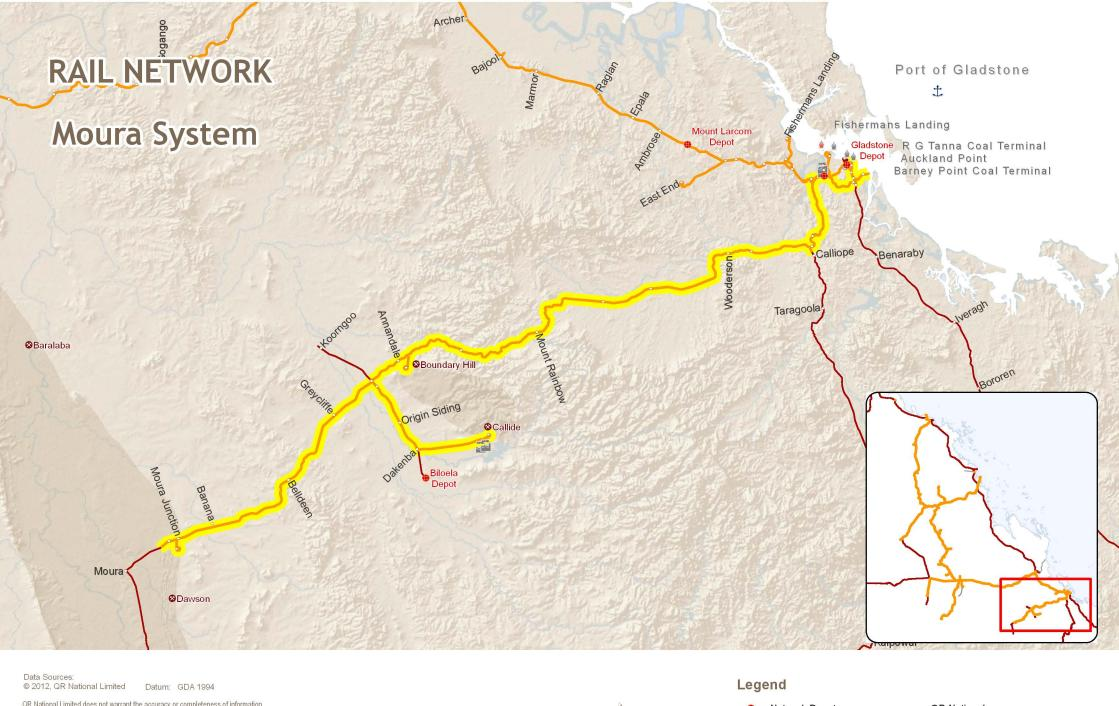
Blackwater Surat Basin Rail Moura



Issue 10.00.1 - 09 October 2012 Contact: aim@qrnational.com.au

QR National Network Assets - 20120911 - \\..\..\QRN_Network_Map_A4_v10_00_1





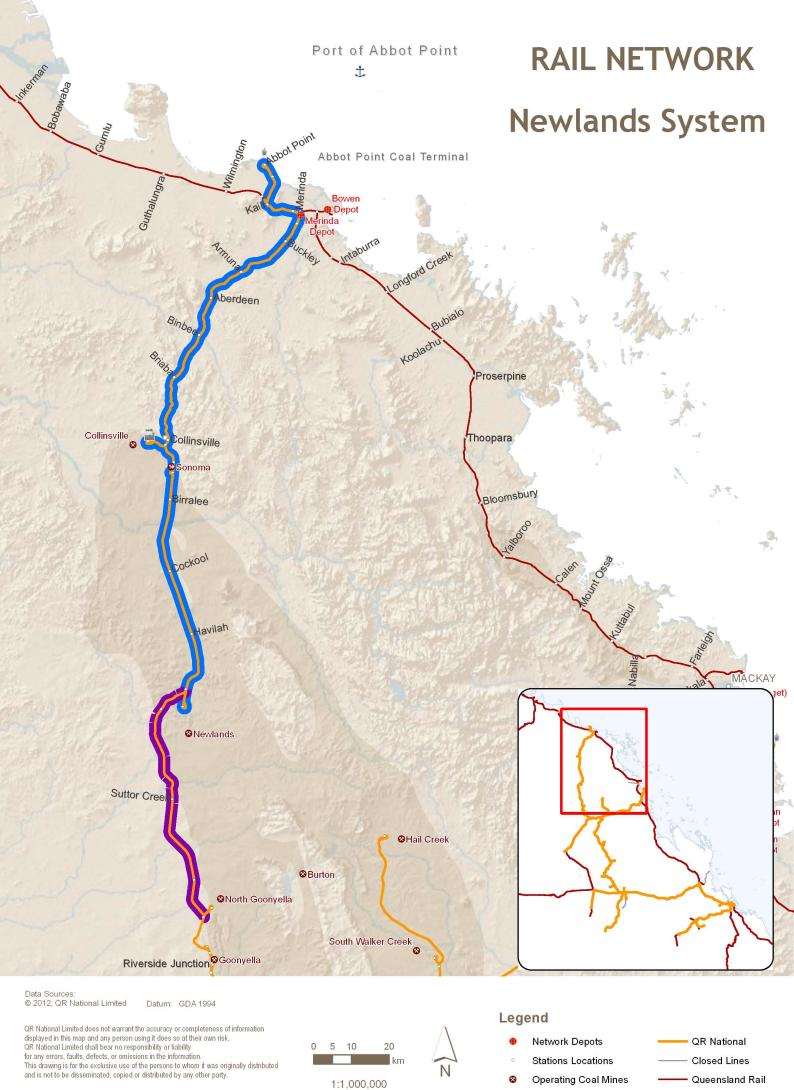
QR National Limited does not warrant the accuracy or completeness of information displayed in this map and any person using it does so at their own risk. QR National Limited shall bear no responsibility or liability for any errors, faults, defects, or omissions in the information.

This drawing is for the exclusive use of the persons to whom it was originally distributed and is not to be disseminated, copied or distributed by any other party.

1:750,000 (when printed at original page size A4)



Network Depots QR National Stations Locations Closed Lines Operating Coal Mines Queensland Rail Power Stations - FossilFuel Closed Rail Lines



(when printed at original page size A4)

Power Stations - FossilFuel -

- Closed Rail Lines

Issue 10.00.1 - 09 October 2012 Contact: aim@qrnational.com.au

QR National Network Assets - 20120911 - \\\...\..\QRN_Network_Map_A4_v10_00_1